

London Rivers Action Plan A Tool for Planners.

MAYOR OF LONDON





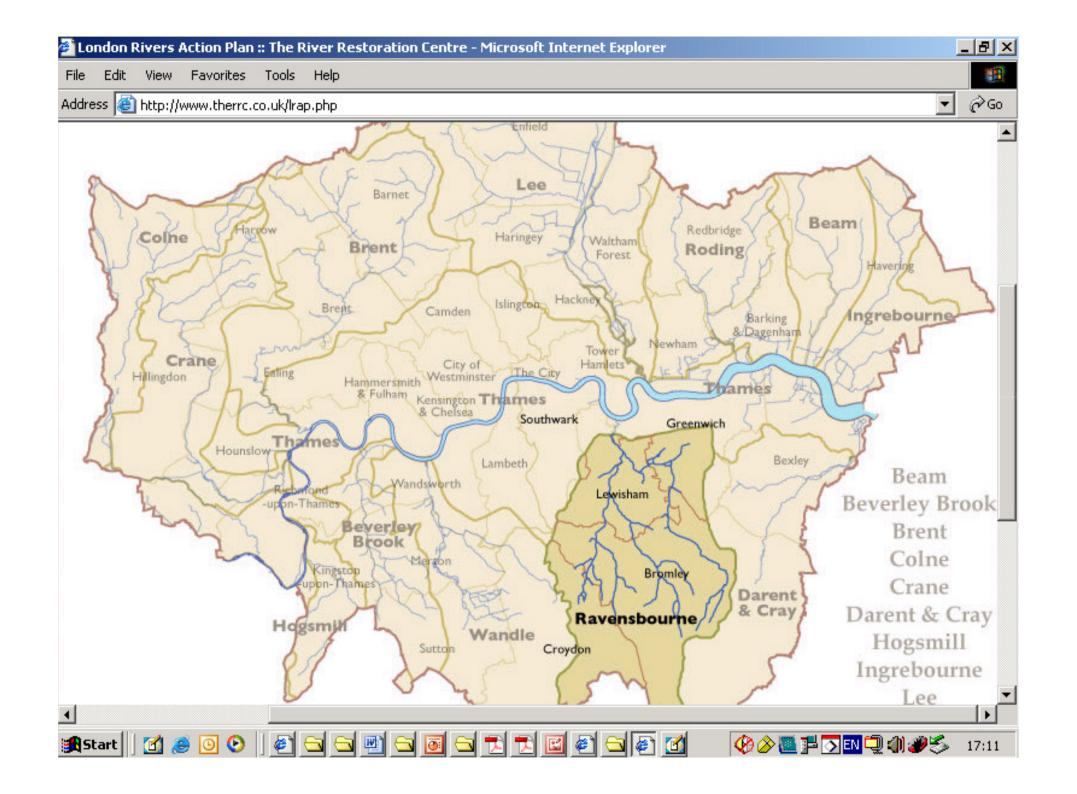


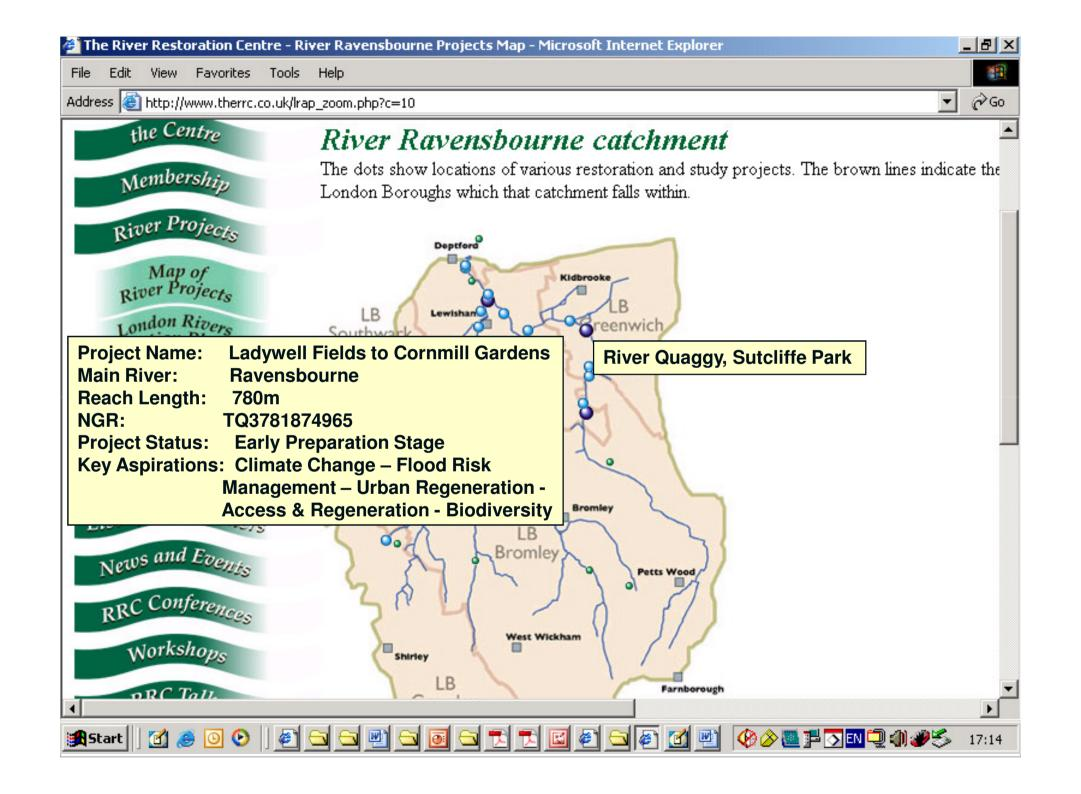


for a living planet











River Quaggy at Sutcliffe Park

Techniques: Re-meandering, backwater creation, de-culverting

Project location: Eltham, South East London

River: Quaggy

London Borough: Greenwich Project end date: 2003 Length: Approx 500m

Upstream grid reference: TQ411748

Partners: Environment Agency, Quaggy Waterways Action

Group, Breheny Engineering, Greenwich Council



For years the River Quaggy at Sutcliffe Park was lost underground in a culvert. Local residents only became aware that a river was there when their homes flooded more frequently as development increased. Rather than further deepening and widening the hidden channel, a decision was made to combine flood risk management with a strategy for river restoration that would benefit the local community.



Boardwalks close to the river and informal wetland area link people to nature

Objective

 To provide additional flood storage area in the form of ponds and lakes, whilst creating an attractive open space for the public.

Design

A new 'low-flow' meandering channel was cut through the park, following its original alignment. The previous culvert was retained, enabling it to take excess water in times of extreme flood events. Flow is now regulated between the two



Open water providing space to manage flood risk and provide access to nature

watercourses by a sluice. To provide further flood water storage, the park itself was lowered and re-shaped to create a floodplain capable of storing a maximum of 85,000 cubic metres of flood water. A network of boardwalks, pathways and viewing points were designed to encourage access to the river and ponds, all of which were an integral part of the scheme for community and wildlife enhancements.

Subsequent Performance - RRC's views

The combination of the new smaller open river together with the old culverts is a good demonstration of how to regulate flow for a range of environmental and flood conditions that should both help reduce future flood risk and low flow scenarios associated with climate change impacts. In addition people have been reconnected to waterscapes and locally completed surveys have indicated that visits to the park have increased by 73%. The open watercourse and wetland pond areas have sustained a range of native plant species since project completion which, together with the natural gravels found at the site, provide a range of habitats necessary for wildlife diversity.





Tel/fax: 01234 752979 Email: rrc@therrc.co.uk http://www.therrc.co.uk

Project name Ladywell Fields to Cornmill Gardens Status Early preparation stage Catchment Ravensbourne Tributary OS grid reference TQ 37818 74965 to TQ 38016 75583 Length (m) of enhancement(s) 780m[°] Type of enhancement(s) Channel enhancements, including low flow meanders; marginal planting; restore pools and riffles; remove concrete bank; re-meandering; establish waterway link footpath. Reasons for enhancement(s) Channel uniform with concrete bed and bank. Parts of this section run through public open space but some section have development at the river edge. Key themes of enhancement(s) Indicate by ticking one or more that apply. ☑ Sustainable urban regeneration/development ☑ Biodiversity/conservation ☑ Fisheries ☑ Education ☑ Recreational amenity (access to nature) ☑ Climate change ☑ Sustainable flood risk management □ Other (please state) Possible constraints The site currently is developed and restoration would need to be through the regeneration process. Potential partnerships This section falls within the Ravensbourne Water Link Way within the East London Green Grid. Falls within the Ravensbourne Corridor Improvement Plan. Approximate cost Unknown Possible funding Unknown Next steps Completion of the Ravensbourne Corridor Improvement Plan Contact details Primary contact: Dave Webb - Environment Agency



Other

Enhanced Environment

- Deculvert 500m of river.
- Provide Flood storage for 600 homes.
- Create wetlands.
- Footpaths and cycleways.
- Outdoor classroom.
- Increased Park Usage.
- Influence Regeneration of Ferrier Estate and Lewisham town centre.








Addressing Sustainable Development.

- Improve flood risk management using natural processes.
- Adaptation to Climate Change.
- Linking people to Nature through Regeneration.
- Improve well being.
- Enhanced Environment for Wildlife.





Policy Framework and Working with Agencies.

- PPS9 and PPS25.
- London Plan.
- Borough UDP's
- Olympic Landscape Framework.
- Thames Catchment Flood Management Plan.

HAPOR OF LONDON





Delivering Opportunities.

Romford Town Centre.

Lewisham, Cornmill Gardens.





Use by Planners.

- Evidence Base for Strategic Planning: A New Plan for London.
- Inform LDF's: Ravensbourne Corridor Improvement Plan.
- Attract funding: Funding confirmed for Ladywell Fields
- Informing NI action Plan: Included within LB Richmond NI 189 Action Plan



Overcoming Issues.

- Strategic approach to respond to environmental and social pressures.
- A platform to utilise the best available evidence.
- A system to provide evidence to local partnership groups to stimulate wider engagement.
- Dispelling myths.



Informing Communities.

- Formation of London Rivers Forum.
- Help a Park 6 out of 10 include River Restoration.





